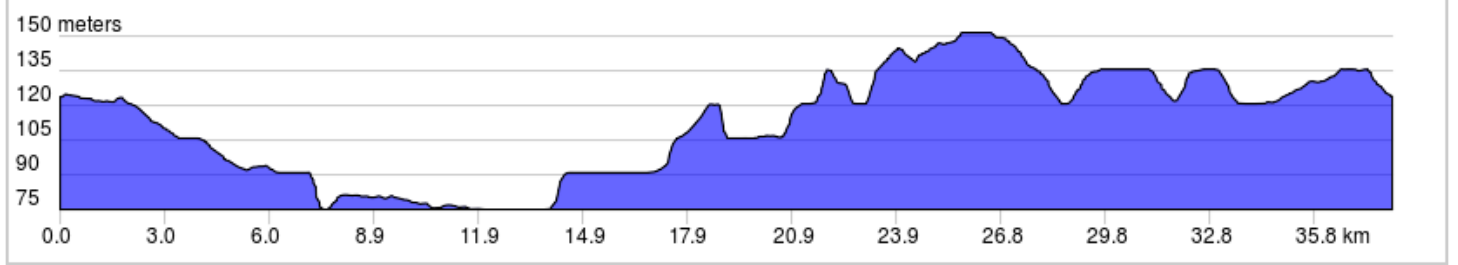
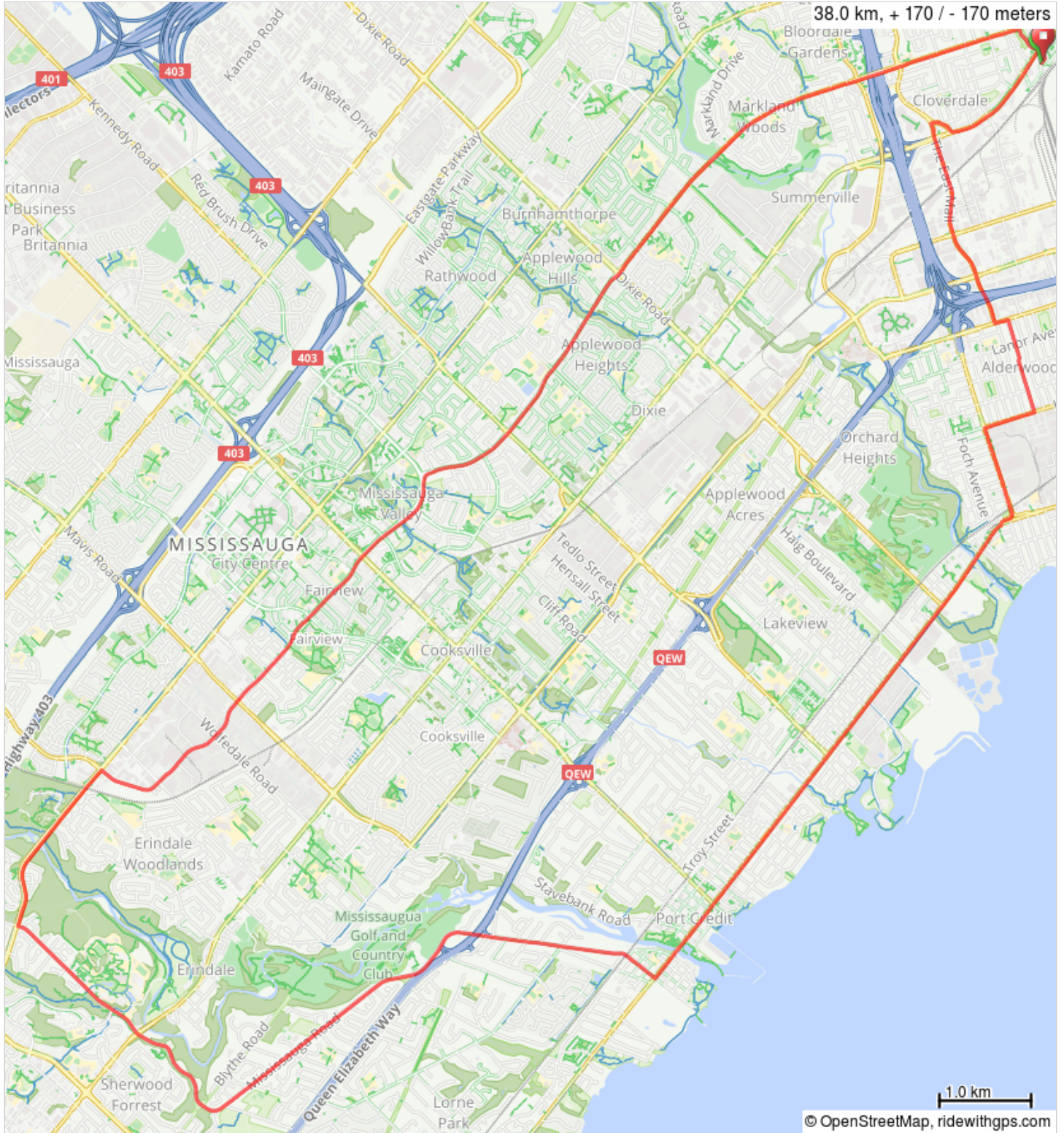



















*Kipling-Port Credit 38 km



*Kipling-Port Credit 38 km

Num	Dist	Type	Note	Next
1.	0.0		Start of route	0.1
2.	0.1		L onto Aukland Rd	0.1
3.	0.2		L onto Dundas St W	1.4
4.	1.5		R onto The East Mall Crescent	0.2
5.	1.8		L onto The East Mall	2.3
6.	4.1		L onto Evans Ave	0.1
7.	4.3		R onto Beta St	1.0
8.	5.3		R onto Horner Ave	0.6
9.	5.9		L onto Brown's Line	1.2
10.	7.0		Slight R onto Lake Shore Blvd W	6.2
11.	13.2		R onto Mississauga Rd N	8.6
12.	21.9		R onto Burnhamthorpe Rd W	2.0
13.	23.9		R onto Central Pkwy W	5.1
14.	29.0		R onto Bloor St	8.5
15.	37.6		R onto Aukland Rd	0.4

37.6 kilometers. +168/-161 meters

Num	Dist	Type	Note	Next
16.	38.0		R onto Subway Crescent	0.0
17.	38.0		End of route	0.0

0.4 kilometers. +0/-0 meters